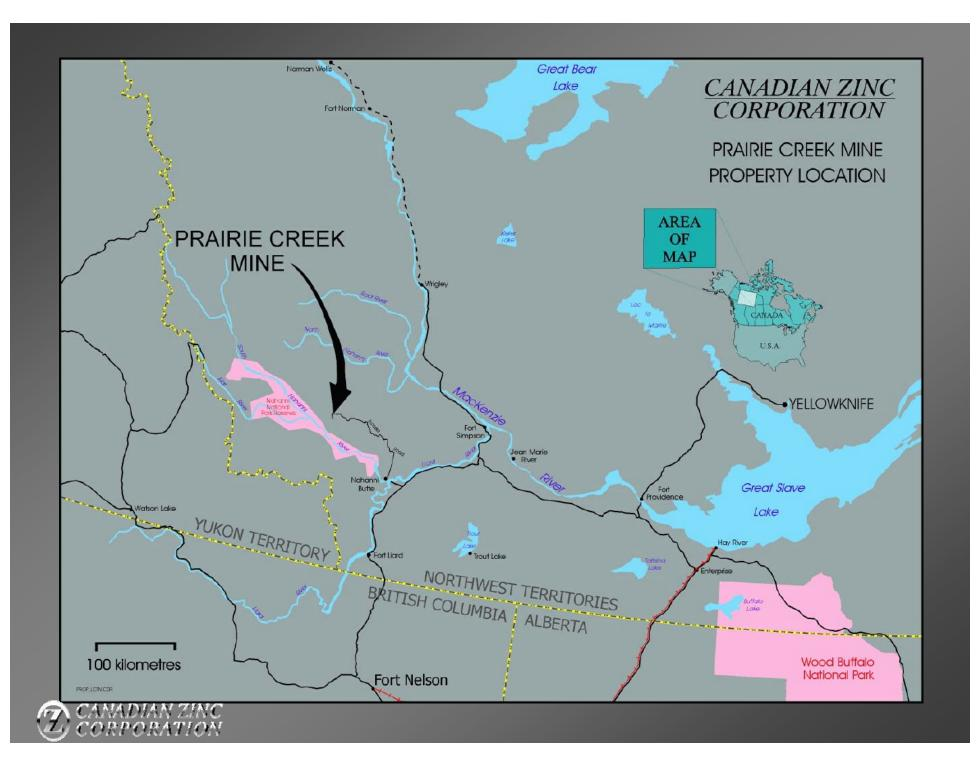
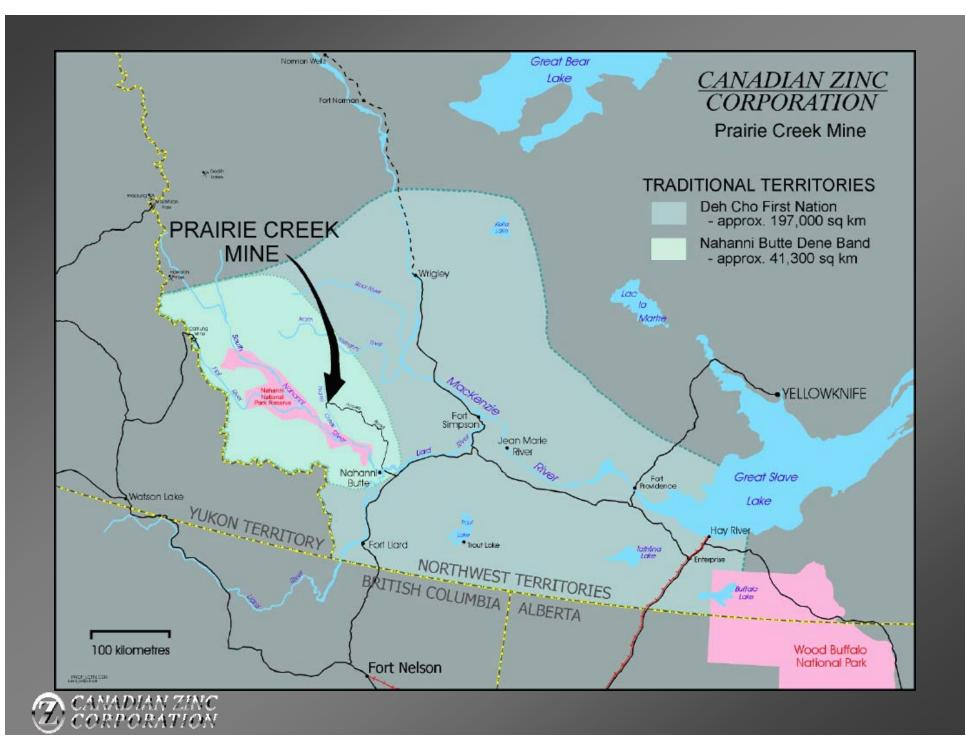
## CANADIAN ZINC CORPORATION

## PHASE 3 SURFACE DRILLING EXPLORATION PROGRAM

MVLWB LUP MV2004C0030 MVEIRB EA 0405-02











#### **History of Permitting Activity – Prairie Creek Mine**

Permit/Licence	Permit/Licence	Permit/Licence	Date of	Date	Elapsed	Expired/	Issuing	Enabling
Type	Identifier No.	Purpose	Application	Issued	Time	Expires	Agency	Legislation
Land Use Permit	N80F249	Winter Road	04-Mar-80	02-Jul-80	59 days	1983	DIAND	TLA&R
Land Use Permit	N80F248	Expl DDH & u/g dev	04-Mar-80	14-Apr-80	41 days	12-Apr-85	DIAND	TLA&R
Water Licence	N3L3-0932	Mining & Milling	30-Jul-80	01-Jul-82	690 days	30-Jun-86	NWTWB	NIWA&R
Quarry Permit	81/42	Gravel quarry	31-Mar-81	02-Jul-81	93 days	Per N80F248	DIAND	TQR
Land Use Permit	N82F761	All weather road	16-Aug-82	N/A	N/A	N/A	DIAND	TLA&R
Land Use Permit	N86C537	Expl DDH	12-Feb-86	07-Apr-86	54 days	30-Oct-86	DIAND	TLA&R
Land Use Permit	N87C668	Expl DDH	21-Jan-87	06-Mar-87	44 days	30-Sep-88	DIAND	TLA&R
Land Use Permit	N92C778	Expl DDH	June 11 1992	27-Jul-92	46 days	30-Dec-94	DIAND	TLA&R
Land Use Permit	N95F346	All weather road	23-Dec-94	N/A	N/A	04-Jan-96	DIAND	TLA&R
Land Use Permit	N95C373	Expl DDH	01-Mar-95	12-Apr-95	42 days	10-Apr-98	DIAND	TLA&R
Land Use Permit	MV2000C0030	Expl DDH (6-7)	28-Jul-00	14-Jun-01	322 days	13-Jun-06	MVLWB	MVRMA
Land Use Permit	MV2000C0030	Cat camp cleanup	28-Jul-00	N/A	250 days	N/A	MVLWB	MVRMA
Land Use Permit	MV2001C0022	Expl DDH (50-60)	05-Mar-01	30-Nov-01	270 days	29-Nov-06	MVLWB	MVRMA
Land Use Permit	MV2001C0023	U/G Decline	05-Mar-01	Sept.10, 2003	920 days	Sept.10, 2008	MVLWB	MVRMA
Water Licence	MV2001L2-0003	Pilot Plant	05-Mar-01	Sept. 10, 2003	920 days	Sept.9, 2008	MVLWB	MVRMA
Winter Road	MV2003F0028	Winter Road	Sept.25, 2003	Pending	524 days+	N/A	MVLWB	MVRMA
Land Use Permit	MV2004C0030	Expl DDH(amend)	June 1, 2004(referred)	Pending	426 days+	N/A	MVLWB	MVRMA
Production LUP and Water Licence	???				????????			



History of Permitting Activity at the Prairie Creek Mine Since the Introduction of the MVRMA (1999)

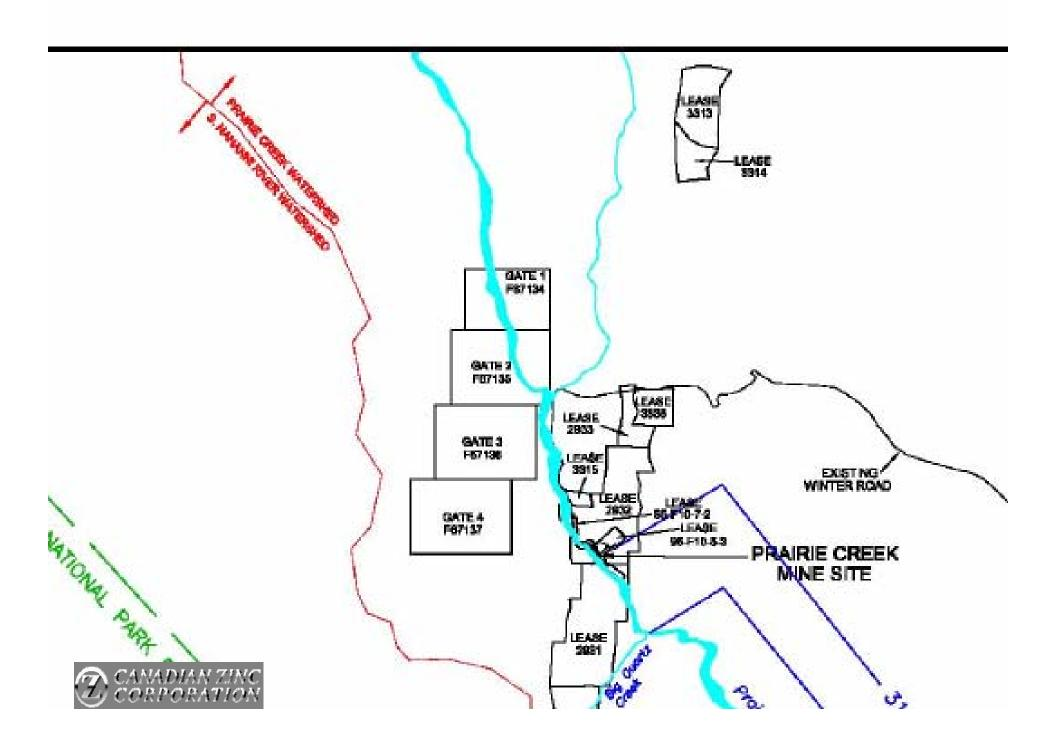
Note	Elapsed	Date	Date of	Permit/Licence	Permit/Licence	Permit/Licence
	Time	Issued	Application	Purpose	Identifier No.	Туре
drilling	322 days	June 14, 2001	July 28, 2000	Expl DDH (6-7)	MV2000C0030	Land Use Permit
clean-up	250 days	remains open	July 28, 2000	Cat camp cleanup	MV2000C0030	Land Use Permit
drilling	270 days	<b>November 30, 2001</b>	March 5, 2001	Expl DDH (50-60)	MV2001C0022	Land Use Permit
Judicial Review pending	920 days	Sept.10, 2003	March 5, 2001	U/G Decline	MV2001C0023	Land Use Permit
Judicial Review pending	920 days	Sept. 10, 2003	March 5, 2001	Pilot Plant	MV2001L2-0003	Water Licence
Judicial Review decision pending	524 days+	Pending	Sept.25, 2003	Winter Road	MV2003F0028	Land Use Permit
EA process presently underway	426 days+	Pending	June 1, 2004(referred)	Expl DDH(amend)	MV2004C0030	Land Use Permit
						Future LUP??

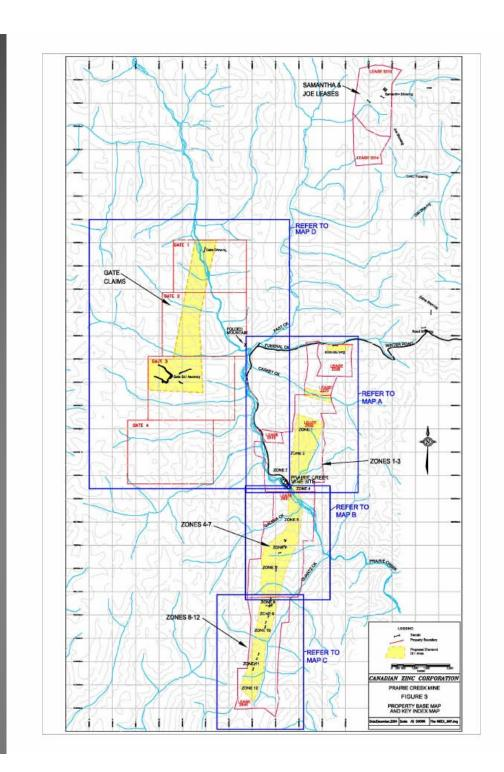


### HISTORY LEADING TO PHASE 3 DRILLING EA

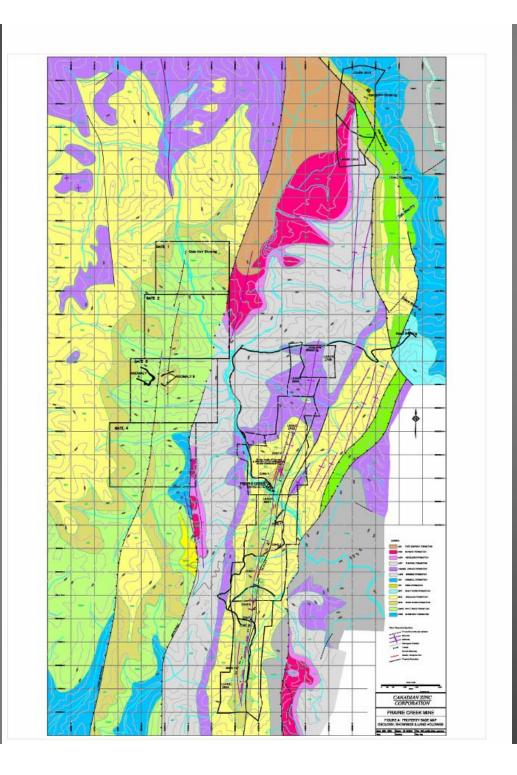
- Phase 2: 50-60 hole diamond drill program was submitted in tandem with an underground decline/pilot plant LUP/water licence application March 2001.
- All were referred to EA May 2001.
- Phase 2 was split off separately early in the EA process
- Phase 2 drilling LUP issued by MVLWB Nov. 2001.
- UG decline LUP and water licence issued Sept. 2003 which negated the need to carry out surface diamond drilling in this area
- Requested clarification of drilling area under LUP MV2001C0022 with MVLWB Dec. 2004.
- Subsequent letter dated Jan. 7, 2005 from MVLWB allowed property drilling, based on this financing and a drill program was proposed.
- April 19, 2004, MVLWB withdrew their previous letter and recommended CZN apply for a Formal Amendment
- CZN applied for a Formal amendment to LUP MV2001C0022 which was referred to EA by Parks Canada on the basis of "public concern about the cumulative effects of this project on the South Nahanni Watershed". MVLWB created new Land Use Permit MV2004C0030 for Phase 3 drilling.
- CZN submitted Detailed Description Report for Phase 3 Drilling to MVEIRB Dec. 2004, EA 0405-02.



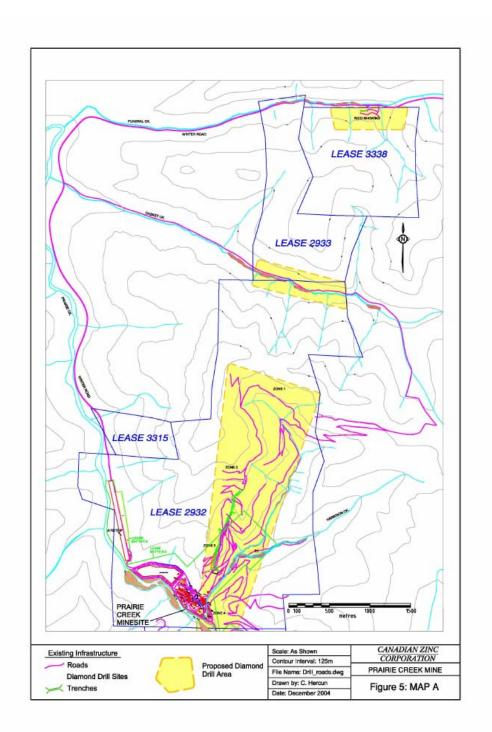








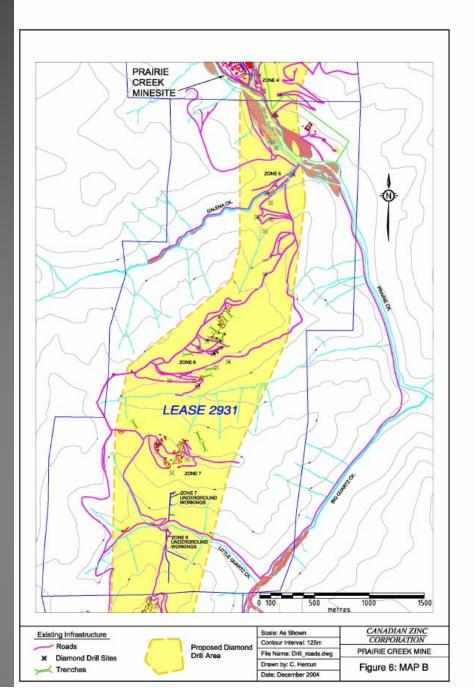








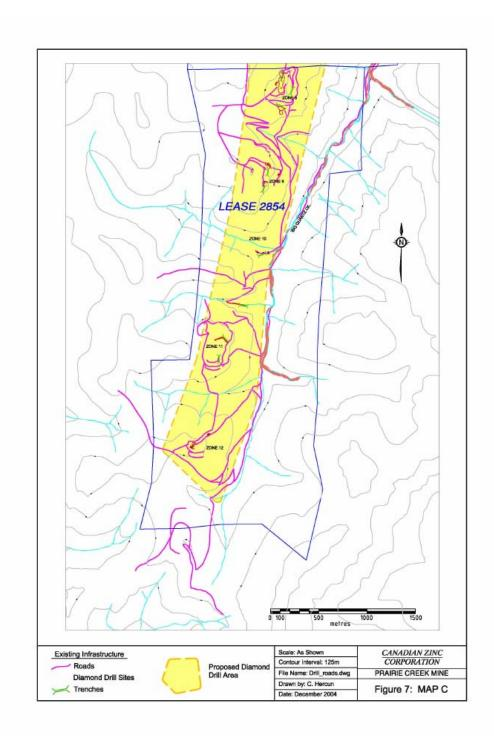












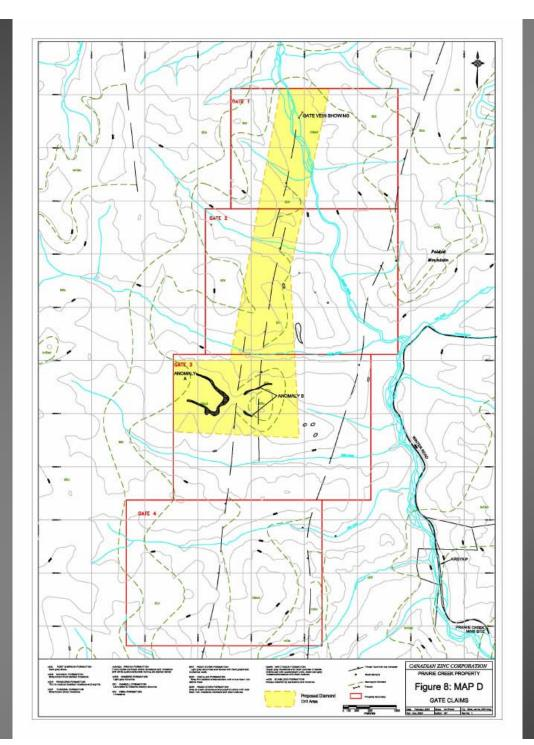









































## PHASE 3 SURFACE DRILLING PROJECT DESCRIPTION REPORT: COMPILATION

- Based on the experience and knowledge of 2 previous diamond drill permits, MV2000C0030 and MV2001C0022 that went through the EA process. Also benefits from the processing of 3 other exploration permits
- All issued conditions, concerns raised in various correspondence, previous Terms of Reference and recent mitigation measures were incorporated into the Description Report.
- The basic drill permit application is the same as the previous applications only covering a larger area but still within the existing mineral leases.
- Previous concerns such as wildlife and fisheries have been further researched through the use of consultants
- The Project Description Report contains a substantial Appendix in order to be a self-standing document for reviewers not familiar with the project background.







#### An Initiative of the Prospectors & Developers Association of Canada

November 26, 2004

Our terms and conditions limit all use of these copyrighted materials. We disclaim all warranties. You cannot modify these materials. See the full Terms and Conditions, included in this document. © Prospectors and Developers Association of Canada (PDAC) 2002-2003. All illustrations © Clearintent Inc. 1998-2003 unless otherwise noted. Contact rights@pdac.ca for inquiries regarding use of illustrations and photos.



#### **TABLE OF CONTENTS**

1					2			
1.1					3			
	1.1.1				4			
	1.1.2				7			
	1.1.3			ng	9			
1.2					10			
	1.2.1							
	1.2.2		Consequences of Erosion					
	1.2.3		Methods of Erosion Control					
	1.2.4		Minimizing Disturbances					
		1.2.4.1		of Vegetation	16			
		1.2.4.2	Soil Cons	ervation	19			
		1.2.4.3	Vehicle ar	nd Equipment Use	21			
	1.2.5		Managing Drainage and Runoff					
		1.2.5.1	Road and	Track Design	22			
			1.2.5.1.1	Planning	22			
			1.2.5.1.2	Location	23			
			1.2.5.1.3	Construction	28			
			1.2.5.1.4	Drainage	30			
			1.2.5.1.5	Creek Crossings	35			
			1.2.5.1.6	Use of Tracks	40			
		1.2.5.2	Ditches a	nd Drains	41			
		1.2.5.3	Bridges a	nd Crossings	42			
			1.2.5.3.1	Vegetation Management	43			
				Types of Crossings	44			
				1.2.5.3.2.1 Open Bottom Structures	45			
				1.2.5.3.2.2Installation of Open Bottom Structures	49			
				1.2.5.3.2.3Closed Bottom Structures	51			
				1.2.5.3.2.4 Installation of Closed Bottom Structures	56			
				1.2.5.3.2.5lce Bridges	58			
				1.2.5.3.2.6Snowfills	60			
				1.2.5.3.2.7Fords	61			
	1.2.6	Controllin	na Sediment		61			
		1.2.6.1		es and Sandbags	62			
		1.2.6.2		S	63			
		1.2.6.3		s and Dams	65			
		1.2.6.4		Traps or Basins	65			
	1.2.7	Special T			66			
		1.2.7.1		rrain	66			
		1.2.7.2		rain	68			
		1.2.7.3		Tropical Terrains	70			
		1.2.7.4		errain	72			
		1.2.7.5		and Riparian Terrain	74			
1.3	Site Mar				75			
	1.3.1				77			
	1.3.2				78			
	1.0.2	1.3.2.1		sources	79			
		1.3.2.2		nd Archeological Resources	80			
	1.3.3			ections	80			
	1.3.4			cuoris	81			
Terms	and Conditi		-		83			



### PHASE 3 DRILLING DESCRIPTION REPORT

#### **Differences from Phase 2:**

- Road access to outlying sites (rehab old roads, new road 'spurs')
- Heli-drilling
- Crossing Prairie Creek

#### Issues:

- Potential wildlife disturbance
- Crossing Prairie Creek

#### **Detailed Description:**

- Incorporates currently acceptable mitigation practices
- Incorporates previous regulatory requirements from past applications
- Relies on guidelines in the new PDAC E3 manual (environmental excellence in exploration)
- Written by Taylor and Harpley, with contributions from Jemmett and Schmidt

- David Harpley, M.Sc., P.Geo. is Canadian Zinc's Environmental Coordinator. He is a geoscientist with over 25 years of consulting experience in geology, geochemistry, groundwater hydrology, baseline studies, impact assessment, EIA report completion, waste management and closure planning for mining projects. David has managed international mining EIA projects, as well as the Kudz-Ze-Kayah mine proposal in the Yukon. Mine projects David has worked on in NWT include Giant, The Con, Colomac, Tundra and Ekati.
- John Jemmett, B.Sc., R.P.Bio. is a senior fisheries biologist with over 33 years of experience in fisheries assessments of mining and industrial projects. John has worked throughout northern BC, the Yukon and Territories on mining and energy projects. He has a good understanding of current requirements and expectations for fisheries and related aquatic programs, mitigation, and impact management planning for mining projects.
- Chris Schmidt, B.Sc., R.P.Bio. is a senior wildlife and habitat biologist with over 33 years of experience in environmental assessment. Chris has worked on many mining projects over the years throughout all regions of BC, the Yukon and NWT. He is familiar with baseline inventory and mapping procedures, provincial standards, and regulatory agency expectations for data needs for project approvals processes. Chris has carried out wildlife surveys, habitat surveys, and terrestrial ecosystem mapping programs.



# PHASE 3 EXPLORATION DRILLING ENVIRONMENTAL ASSESSMENT

 The Environmental Assessment processing of this application must be kept in perspective to the scope of the proposed exploration program.

